Details

Queensland Police Service

Report no .: QP1900984281

Traffic Crash - With Injury [1410] Occurrence Type:

Occurrence time: 14/05/2019 17:00 -Reported time: 21/05/2019 10:00

Place of offence: LINKFIELD RD between GYMPIE RD and GYMPIE ARTERIAL ROAD ON RAMP.

BTWN () & (S) INTERSECTIONS BALD HILLS QLD 4036 Australia (Patrol group:

NORTH GATEWAY, Court Dist./Div.: BRISBANE/SANDGATE, Region:

BRISBANE, District: NORTH BRISBANE, Division: CARSELDINE,

Clearance status: Open

Traffic Crash - With Injury (rear ender) Linkfield Rd between Gympie and Gympie Arterial Rds, Bald Hills U1: Sch4p4(6)

Outlander Wath (6)

Outlander Wath (7)

Outlander Wath (7) Summary:

2013 silver Toyota Rav 4 Wagon Sch4p4(6) U2: Sch4p4(6)

Emergency services did not attend. Drivers

exchanged details at scene.

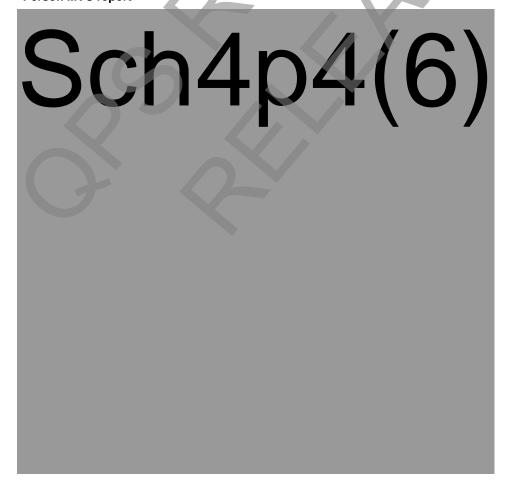
Concluded summary:

Printed: 23/11/2022 13:10 by 4011749

Involved persons:

Sch4p4(6) / Driver / Sch4p4(6)

Person MVC report



In confidence

Printed by: 4011749 Date: 23/11/2022 13:10 Computer: PC547623 Page 1 of 10

Sch4p4(6)

Sch4p4(6)

Sch4p4(6)

2. Sch4p4(6)

/ Driver; Informant; Injured / Sch4p4(6)

Person MVC report

Sch4p4(6)

In confidence

Printed by: 4011749 Date: 23/11/2022 13:10 Computer: PC547623 Page 2 of 10

Sch4p4(6)

Sch4p4(6)

Involved addresses:

- LINKFIELD RD / Occurrence address / BTWN () & (S) INTERSECTIONS, BALD HILLS, QLD, Australia 4036 (Patrol group: NORTH GATEWAY, Court Dist./Div.: BRISBANE/SANDGATE, Region: BRISBANE, District: NORTH BRISBANE, Division: CARSELDINE, Stats area: 305071037, Beat: BALD HILLS)
- LINKFIELD RD / In vicinity of / BTWN (W) & (M) INTERSECTIONS, BALD HILLS, QLD, Australia 4036 (Patrol group: NORTH GATEWAY, Court Dist./Div.: BRISBANE/SANDGATE, Region: BRISBANE, District: NORTH BRISBANE, Division: CARSELDINE, Stats area: 305071037, Beat: BALD HILLS)

Involved comm addresses:

Involved vehicles:

1. [Damaged: Involved in crash] [Car: Station wagon] 2017 MITSUBISHI OUTLANDER Sch4p4(6)

Vehicle MVC report

Occurrence: QP1900984281 Traffic Crash - With Injury [1410]

@21/05/2019 10:00 (LINKFIELD RD between GYMPIE RD and GYMPIE ARTERIAL ROAD ON RAMP, BTWN () & (S) INTERSECTIONS BALD HILLS QLD 4036 Australia (Patrol group: NORTH GATEWAY, Court

Dist./Div.: BRISBANE/SANDGATE

Task: T1902380942 [Init rpt - Closed] Due: 31/05/2019 14:00

#4038151 PALMER, B. ->#4038151 PALMER, B. [Med] Traffic Crash - With Injury (rear ender), Linkfield Rd between Gympie and Gympie QP1900984281 Traffic Crash - With Injury [1410] @21/05/2019 10:00 (LINKF

Unit #: 001

Communication device: Communication device

text:

Window tint: Cruise control: Bullbar:

Commercial use: No

Type of business: Name/sign on vehicle:

Positions occupied: 1 - Front right (1 pers)

Number of occupants: 1 Direction headed: On(street/road/hwy):

Origin of journey town:
Origin of journey state:

Main purpose of

journey:

Main purpose text: Sec. purpose of

journey:

Sec. purpose text:
Intended action:
Intended action text:
Engaged in towing:
Dangerous goods:
No

Damage points: 1 Front/bonne

Damage points text:

Degree of damage: Minor

Mechanical inspection

req.:

Odometer reading: Lighting conditions: Weather conditions: Road conditions: Traffic violation: Vehicle defects: Driver condition: Excessive speed: Miscellaneous: Other:

2. [Damaged; Involved in crash] [Car: Station wagon] 2013 TOYOTA RAV4 Sch4p4(6)

Vehicle MVC report

Occurrence: QP1900984281 Traffic Crash - With Injury [1410]

@21/05/2019 10:00 (LINKFIELD RD between GYMPIE RD and GYMPIE ARTERIAL ROAD ON RAMP, BTWN

In confidence

Printed by: 4011749 Date: 23/11/2022 13:10 Computer: PC547623 Page 4 of 10

() & (S) INTERSECTIONS BALD HILLS QLD 4036 Australia (Patrol group: NORTH GATEWAY, Court

Dist./Div.: BRISBANE/SANDGATE

Task: T1902380942 [Init rpt - Closed] Due: 31/05/2019 14:00

#4038151 PALMER, B. ->#4038151 PALMER, B. [Med] Traffic Crash - With Injury (rear ender), Linkfield Rd between Gympie and Gympie QP1900984281 Traffic Crash - With Injury [1410] @21/05/2019 10:00 (LINKF

Unit #: Communication device: Communication device

Window tint: Cruise control: Bullbar:

Commercial use: No Type of business: Name/sign on vehicle:

Positions occupied: 1 - Front right (1 pers)

Number of occupants: Direction headed: On(street/road/hwy): Origin of journey town: Origin of journey state: Main purpose of

journey:

Main purpose text: Sec. purpose of

journey:

Sec. purpose text: Intended action: Intended action text: Engaged in towing: No Dangerous goods: No 2 Rear/back

Damage points: Damage points text:

Degree of damage:

Mechanical inspection

req.: Odometer reading:

Lighting conditions: Weather conditions: Road conditions: Traffic violation: Vehicle defects: Driver condition: Excessive speed: Miscellaneous:

Involved officers:

Other:

1. Reporting station / 9 / CARSELDINE STATION / 5097 / QPS / Assignable / 21/05/2019 / 20190521 --:--:--

Moderate-towed away

2. Reporting officer / 9 / PALMER, B. / #4038151 / QPS / Police officer / 3167 FORTITUDE VALLEY STATION ECHO TEAM (BROOKES ST and WICKHAM ST NB, FORTITUDE VALLEY QLD 4006 Australia (Patrol group: FORTITUDE VALLEY, Court Dist./Div.: BRISBANE/CENTRAL, Region: BRISBANE, District: NORTH BRISBANE, Division: FORTITUDE VALLEY, Stats area: 305011227)) / 21/05/2019 / 20190521 --:--:---

Involved property:

In confidence

Printed by: 4011749 Date: 23/11/2022 13:10 Computer: PC547623 Page 5 of 10

Modus operandi:		
Reports:		

Supplementary report

Occurrence: QP1900984281 Traffic Crash - With Injury [1410]

@21/05/2019 10:00 (LINKFIELD RD between GYMPIE RD and GYMPIE ARTERIAL ROAD ON RAMP, BTWN () & (S) INTERSECTIONS BALD HILLS QLD 4036 Australia (Patrol

group: NORTH GATEWAY, Court Dist./Div.:

BRISBANE/SANDGATE

Task: T1904660814 [Data quality related - Closed] Due:

29/10/2019 05:52 #4033900 PRENTICE, S. ->#4033900 PRENTICE, S. [Low] cleansing QP1900984281 Traffic Crash - With Injury [1410] @21/05/2019 10:00 (LINKFIELD RD between GYMPIE RD and GYMPIE ARTERIAL ROAD

ON R

Author: #4033900 PRENTICE, S.

Report time: 01/10/2019 05:53 Entered by: #4033900 PRENTICE, S

Entered time: 01/10/2019 05:53

Remarks: Road Safety cleansed narrative – DO NOT MODIFY

Narrative:

LOCATION OF INCIDENT:

This crash occurred on Linkfield Rd WB between Gympie Rd and Gympie Arterial Rd, Bald Hills.

Linkfield Rd WB consists of 3 normal lanes in a Westerly orientation. The traffic is separated from Eastbound traffic by a solid median. The crash occurred on a straight stretch of road between two sets of traffic lights.

This incident occurred at approximately 5:00pm on the 14th day of May 2019. It was dusk with clear weather and a dry road.

There were no objects obscuring visibility on Linkfield Rd.

At the time of the incident, traffic flow was heavy in both directions on Linkfield Rd as it was peak hour.

VEHICLES and PERSONS INVOLVED:

The vehicle sustained minor damage to the front bonnet. The vehicle was not towed from the scene and airbags did not deploy.

Insurance Company:

Unit 2 is a Silver 2013 Toyota Rav 4 wagon bearing QLD reg xxxxxxxbeing driven by xxxxx. The vehicle was travelling West on Linkfield Rd, directly in front of Unit 1 just prior to the crash and is owned by the driver who resides atxxxxxxxxxx.

The vehicle sustained moderate damage to the rear door and bumper. The vehicle was towed from the scene at the owner's expense.

In confidence

Printed by: 4011749 Date: 23/11/2022 13:10 Computer: PC547623 Page 6 of 10

Insurance Company: xxxxx

There are no other witnesses to the crash and nil CCTV footage.

WHAT OCCURRED:

Both vehicles were travelling West on Linkfield Rd at the time of the crash. Unit 1 was immediately behind Unit 2.

Unit 2 stopped due to built up traffic on the road and Unit 1 failed to brake in time, crashing into the back of Unit 2. Both drivers pulled over and exchanged details.

Police from Carseldine Police Station did not attend the crash location and took up both parties at a later date.

Unit 1 made admissions to involvement in the crash.

INJURIES:

QAS did not attend Sch4p4(6)

Queensland Fire Rescue Service did not attend the scene.

INVESTIGATION OF INCIDENT:

Police did not attend the scene. Unit 2 reported the incident to police on 21/05/19 at the request of his insurance company Sch4p4(6)

Constable xxxxxx obtained versions from Unit 1 and Unit 2.

Photographs of Unit 2 were provided by the informant.

RECOMMENDATION:

Due to the minor damage, injury, the fact that both parties exchanged details at the time and the lack of CCTV or witnesses, recommend the matter be finalised with no further action. Unit 1 made admissions to involvement but stated no careless or reckless factors that would have caused the crash.

Supplementary report

Occurrence: QP1900984281 Traffic Crash - With Injury [1410]

@21/05/2019 10:00 (LINKFIELD RD between GYMPIE RD and GYMPIE ARTERIAL ROAD ON RAMP, BTWN () & (S) INTERSECTIONS BALD HILLS QLD 4036 Australia (Patrol

group: NORTH GATEWAY, Court Dist./Div.:

BRISBANE/SANDGATE

Task: T1904660814 [Data quality related - Closed] Due:

29/10/2019 05:52 #4033900 PRENTICE, S. ->#4033900 PRENTICE, S. [Low] cleansing QP1900984281 Traffic Crash - With Injury [1410] @21/05/2019 10:00 (LINKFIELD RD between GYMPIE RD and GYMPIE ARTERIAL ROAD

ON R

Author: #4033900 PRENTICE, S.

Report time: 01/10/2019 05:55

Entered by: #4033900 PRENTICE, S. Entered time: 01/10/2019 05:54
Remarks: Amendments

Narrative:

This crash has been cleansed on behalf of the Road Crash Data Unit

MVC report

Occurrence: QP1900984281 Traffic Crash - With Injury [1410]

In confidence

Printed by: 4011749 Date: 23/11/2022 13:10 Computer: PC547623 Page 7 of 10

@21/05/2019 10:00 (LINKFIELD RD between GYMPIE RD and GYMPIE ARTERIAL ROAD ON RAMP, BTWN () & (S) INTERSECTIONS BALD HILLS QLD 4036 Australia (Patrol group: NORTH GATEWAY, Court

Dist./Div.: BRISBANE/SANDGATE

T1902380942 [Init rpt - Closed] Due: 31/05/2019 14:00 Task:

#4038151 PALMER, B. ->#4038151 PALMER, B. [Med] Traffic Crash - With Injury (rear ender), Linkfield Rd between Gympie and Gympie QP1900984281 Traffic Crash - With Injury [1410] @21/05/2019 10:00 (LINKF

Reporting officer: #4038151 PALMER, B. Report time: 21/05/2019 10:00 Entered by: #4038151 PALMER, B. 22/05/2019 08:10 Entered time:

Reporting officer FCU investigating: No

attended scene: FCU officer:

> Police vehicle No

2 Number of units Off/on road: On road

involved: involved:

Rear-end Nature of crash:

Severity of crash: Injury (medical treatment - not admitted)

Vehicle towed from

Prop. Damage value: Speed limit: 60 Number of lanes: Horizontal road Straight alignment:

Vertical road Level

alignment:

Roadway feature: No feature Site conditions: Not applicable Road surface: Sealed - dry No traffic control Traffic control: Lighting conditions: Darkness - lighted

Atmospheric Clear

conditions:

Not applicable Visibility conditions: Road conditions: Not applicable

301 VEH'S SAME DIRECTION: REAR END DCA code primary:

DCA code sub-

category:

DCA code reason:

Narrative:

LOCATION OF INCIDENT:

This crash occurred on Linkfield Rd WB between Gympie Rd and Gympie Arterial Rd, Bald Hills.

Linkfield Rd WB consists of 3 normal lanes in a Westerly orientation. The traffic is separated from Eastbound traffic by a solid median. The crash occurred on a straight stretch of road between two sets of traffic lights.

This incident occurred at approximately 5:00pm on the 14th day of May 2019. It was dusk with clear weather and a dry road.

There were no objects obscuring visibility on Linkfield Rd.

At the time of the incident, traffic flow was heavy in both directions on Linkfield Rd as it was peak hour.

VEHICLES and PERSONS INVOLVED:

<u>Unit 1 is a Black 2017 Mitsubishi Outlander wagon bearing Sch4p4(6)</u> being driven by The vehicle was travelling West on Linkfield Rd just prior to the crash and is owned by the driver who resides at Sch4p4(6)

The vehicle sustained minor damage to the front bonnet. The vehicle was not towed from the

In confidence

Printed by: 4011749 Date: 23/11/2022 13:10 Computer: PC547623 Page 8 of 10

scene and airbags did not deploy.

Insurance Company:

Unit 2 is a Silver 2013 Toyota Rav 4 wagon bearing Sch4p4(6) being driven by Sch4p4(6) The vehicle was travelling West on Linkfield Rd, directly in front of Unit 1 just prior to the crash and is owned by the driver who resides at Sch4p4(6)

The vehicle sustained moderate damage to the rear door and bumper. The vehicle was towed from the scene at the owner's expense.

Insurance Company: RACQ

There are no other witnesses to the crash and nil CCTV footage.

WHAT OCCURRED:

Both vehicles were travelling West on Linkfield Rd at the time of the crash. Unit 1 was immediately behind Unit 2.

Unit 2 stopped due to built up traffic on the road and Unit 1 failed to brake in time, crashing into the back of Unit 2. Both drivers pulled over and exchanged details.

Police from Carseldine Police Station did not attend the crash location and took up both parties at a later date.

Unit 1 made admissions to involvement in the crash.

INJURIES:

QAS did not attend Sch4p4(6)

Queensland Fire Rescue Service did not attend the scene.

INVESTIGATION OF INCIDENT:

Police did not attend the scene. Unit 2 reported the incident to police on 21/05/19 at the request of his insurance company Sch4p4(6)

Constable PALMER obtained versions from Unit 1 and Unit 2.

Photographs of Unit 2 were provided by the informant.

RECOMMENDATION:

Due to the minor damage, injury, the fact that both parties exchanged details at the time and the lack of CCTV or witnesses, recommend the matter be finalised with no further action. Unit 1 made admissions to involvement but stated no careless or reckless factors that would have caused the crash.

MVC Diagram

Occurrence: QP1900984281 Traffic Crash - With Injury [1410]

@21/05/2019 10:00 (LINKFIELD RD between GYMPIE RD and GYMPIE ARTERIAL ROAD ON RAMP, BTWN () & (S) INTERSECTIONS BALD HILLS QLD 4036 Australia (Patrol

group: NORTH GATEWAY, Court Dist./Div.:

BRISBANE/SANDGATE

Task: T1902380942 [Init rpt - Closed] Due: 31/05/2019 14:00 #4038151 PALMER, B. -

>#4038151 PALMER, B. [Med] Traffic Crash - With Injury (rear ender), Linkfield Rd between Gympie and Gympie QP1900984281 Traffic Crash - With Injury [1410]

@21/05/2019 10:00 (LINKF

In confidence

Printed by: 4011749 Date: 23/11/2022 13:10 Computer: PC547623 Page 9 of 10

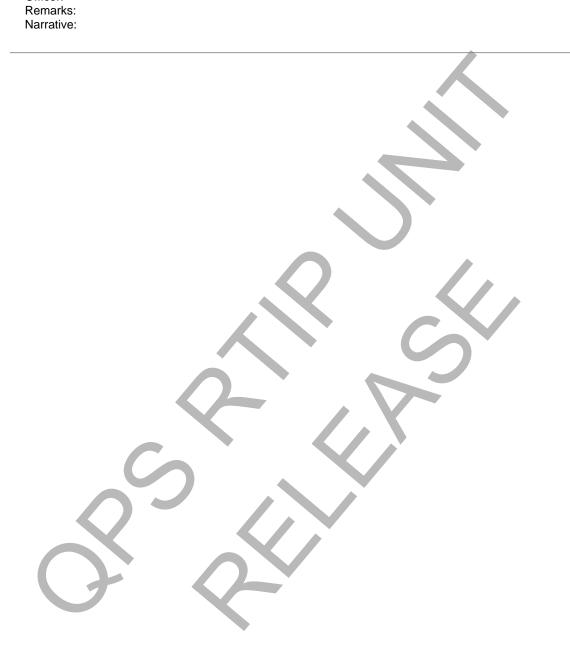
Author:

#4038151 PALMER, B.

Report time: Entered by:

#4038151 PALMER, B. 22/05/2019 08:10

Entered time: Person: Address: Vehicle: Officer: Remarks:



Printed by: 4011749 Date: 23/11/2022 13:10 Computer: PC547623 Page 10 of 10

Details

Queensland Police Service

QP2101063935 Report no .:

Traffic Crash - With Injury [1410] Occurrence Type:

Occurrence time: 05/06/2021 17:30 -Reported time: 10/06/2021 20:00

Place of offence: LINKFIELD RD between GYMPIE RD and GYMPIE ARTERIAL ROAD ON RAMP.

BTWN () & (S) INTERSECTIONS BALD HILLS QLD 4036 Australia (Patrol group:

NORTH GATEWAY, Court Dist./Div.: BRISBANE/SANDGATE, Region:

BRISBANE, District: NORTH BRISBANE, Division: CARSELDINE,

Finalised Clearance status:

TRAFFIC CRASH WITH INJURY - Linkfield Rd, Bald Hills. U1 Sch4p4(6) U2 Sch4p4(6) U3 Sch4p4(6) Summary:

U3 Sch4p4(6)

Concluded summary: Concluded TIN issued

Printed: 23/11/2022 13:13 by 4011749

Involved persons:

/ Owner / Sch4p4(6) Sch4p4(6)

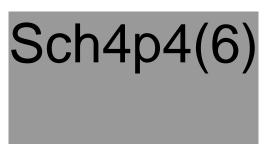
Sch4p4(6) / Driver; Owner / Sch4p4(6)

Person MVC report

Sch4p4(6)

In confidence

Printed by: 4011749 Date: 23/11/2022 13:13 Computer: PC547623 Page 1 of 12



What happened?

I was travelling west on Linkfield Rd. We were sitting at the lights when the other car has hit us from behind which has in turn shunted us into the one in front.



3. Sch4p4(6)

/ Driver; Owner / Sch4p4(6)

Person MVC report

Sch4p4(6)

In confidence

Printed by: 4011749 Date: 23/11/2022 13:13 Computer: PC547623 Page 2 of 12

Blood drug result:

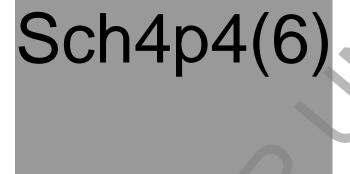
Narrative:

It was just outside the Bunnings there on Linkfield Road.

Sch4p4(6)

Q: Tell me what happened.

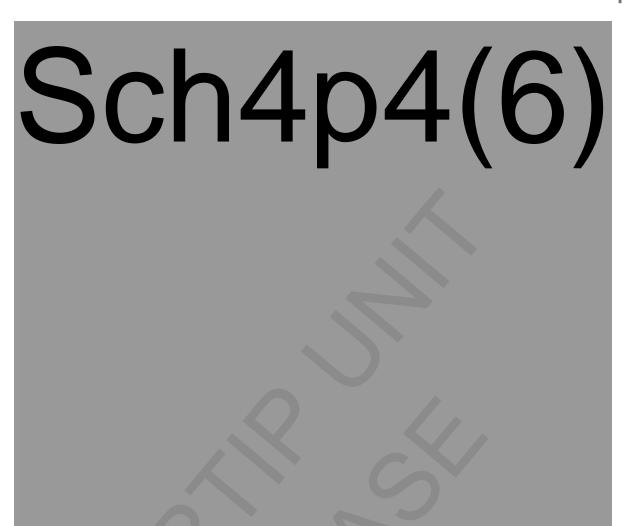
A: Okay so I'd merged off the highway, come around, was coming down over the bridge down the hill and then all of a sudden the cars in front just slammed on their brakes and then I just couldn't stop in time so I hit the person in front of me and pushed them into the person in front of them.





In confidence

Printed by: 4011749 Date: 23/11/2022 13:13 Computer: PC547623 Page 3 of 12



4. Sch4p4(6)

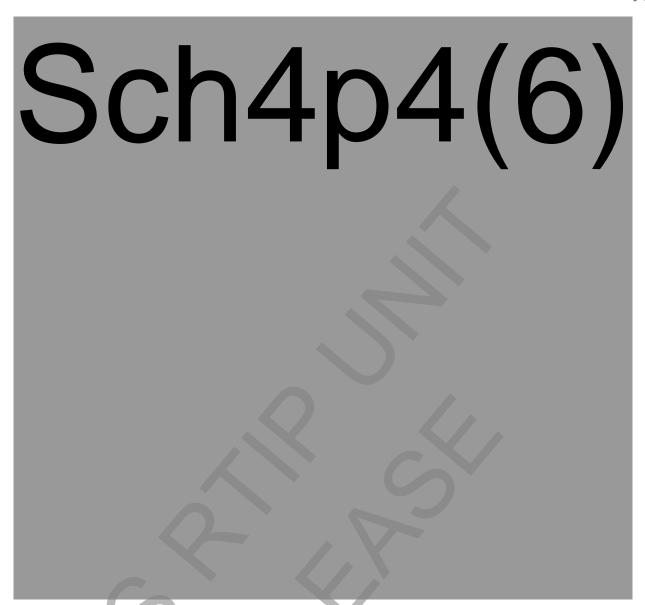
/ Driver; Informant; Injured / Sch4p4(6)

Person MVC report

Sch4p4(6)

In confidence

Printed by: 4011749 Date: 23/11/2022 13:13 Computer: PC547623 Page 4 of 12



Involved addresses:

- LINKFIELD RD / Occurrence address / BTWN () & (S) INTERSECTIONS, BALD HILLS, QLD, Australia 4036 (Patrol group: NORTH GATEWAY, Court Dist./Div.: BRISBANE/SANDGATE, Region: BRISBANE, District: NORTH BRISBANE, Division: CARSELDINE, Stats area: 305071037, Beat: BALD HILLS)
- LINKFIELD RD / In vicinity of / EASTERN INTERSECTION, BALD HILLS, QLD, Australia 4036 (Patrol group: INNER WEST, Court Dist./Div.: BRISBANE/SANDGATE, Region: BRISBANE, District: NORTH BRISBANE, Division: ALBANY CREEK, Stats area: 305071037, Beat: BALD HILLS)

Involved vehicles:

[Damaged; Involved in crash] [Car: Dual cab] 2019 MITSUBISHI TRITON Sch4p4(6)

In confidence

Printed by: 4011749 Date: 23/11/2022 13:13 Computer: PC547623 Page 5 of 12

Sch4p4(6)

Vehicle MVC report

Occurrence: QP2101063935 Traffic Crash - With Injury [1410]

@10/06/2021 20:00 (LINKFIELD RD between GYMPIE RD and GYMPIE ARTERIAL ROAD ON RAMP, BTWN () & (S) INTERSECTIONS BALD HILLS QLD 4036 Australia (Patrol group: NORTH GATEWAY, Court

Dist./Div.: BRISBANE/SANDGATE

Task:

Unit #: 00 Communication device: Communication device

text:

Window tint: Cruise control: Bullbar:

Commercial use: No Type of business:

Name/sign on vehicle:

Positions occupied: 1 - Front right (1 pers)

Number of occupants: Direction headed: On(street/road/hwy): Origin of journey town: Origin of journey state: Main purpose of

journey:

Main purpose text: Sec. purpose of

journey:

Sec. purpose text:
Intended action:
Intended action text:
Engaged in towing:
Dangerous goods:
No

Damage points:
Damage points text:

Degree of damage: Moderate-driveable

1 Front/bonnet

Mechanical inspection

req.:

Odometer reading:
Lighting conditions:
Weather conditions:
Road conditions:
Traffic violation:
Vehicle defects:
Driver condition:
Excessive speed:

Other:

[Damaged: Involved in crash] [Car: Dual cab] 2007 MAZDA B3000 Sch4p4(6)

Vehicle MVC report

Miscellaneous:

Occurrence: QP2101063935 Traffic Crash - With Injury [1410]

@10/06/2021 20:00 (LINKFIELD RD between GYMPIE RD and GYMPIE ARTERIAL ROAD ON RAMP, BTWN () & (S) INTERSECTIONS BALD HILLS QLD 4036 Australia (Patrol group: NORTH GATEWAY, Court

Dist./Div.: BRISBANE/SANDGATE

Task:

Unit #: 002 Communication device: Communication device text:

In confidence

Printed by: 4011749 Date: 23/11/2022 13:13 Computer: PC547623 Page 6 of 12

Window tint: Cruise control: Bullbar:

Commercial use: No Type of business: Name/sign on vehicle:

Positions occupied: 1 - Front right (1 pers); 3 - Front left (1 pers)

Number of occupants: 2 Direction headed: On(street/road/hwy): Origin of journey town: Origin of journey state:

Main purpose of

journey:

Main purpose text: Sec. purpose of

journey:

Sec. purpose text:
Intended action:
Intended action text:
Engaged in towing:
Dangerous goods:
No

Damage points: 1 Front/bonnet; 2 Rear/back

Damage points text:

Degree of damage: Minor

Mechanical inspection

req.:

Odometer reading: Lighting conditions: Weather conditions: Road conditions: Traffic violation: Vehicle defects: Driver condition: Excessive speed: Miscellaneous: Other:

3. [Damaged; Involved in crash] [Car: Hatchback] 2020 MAZDA 3 Sch4p4(6)

Vehicle MVC report

Occurrence: QP2101063935 Traffic Crash - With Injury [1410]

@10/06/2021 20:00 (LINKFIELD RD between GYMPIE RD and GYMPIE ARTERIAL ROAD ON RAMP, BTWN () & (S) INTERSECTIONS BALD HILLS QLD 4036 Australia (Patrol group: NORTH GATEWAY, Court

Dist./Div.: BRISBANE/SANDGATE

Task:

Unit #: 003
Communication device:
Communication device

text:

Window tint: Cruise control: Bullbar:

Commercial use: No

Type of business: Name/sign on vehicle:

Positions occupied: 1 - Front right (1 pers); 3 - Front left (1 pers)

Number of occupants: 2 Direction headed: On(street/road/hwy): Origin of journey town: Origin of journey state: Main purpose of

journey:

Main purpose text:

In confidence

Printed by: 4011749 Date: 23/11/2022 13:13 Computer: PC547623 Page 7 of 12

Sec. purpose of journey:

Sec. purpose text:
Intended action:
Intended action text:
Engaged in towing:
Dangerous goods:
No

Damage points: 2 Rear/back

Damage points text:

Degree of damage: Moderate-driveable

Mechanical inspection

eq.:

Odometer reading:
Lighting conditions:
Weather conditions:
Road conditions:
Traffic violation:
Vehicle defects:
Driver condition:
Excessive speed:
Miscellaneous:



Other:

- Assisting officer / 9 / CARMICHAEL, D. / #4013700 / QPS / Police officer / 2185 PENINSULA VOLUME INVESTIGATIONS (POLICE STATION AND WATCH HOUSE, 195 REDCLIFFE PDE, REDCLIFFE, QLD Australia 4020 (Patrol group: PENINSULA, Court Dist./Div.: REDCLIFFE, Region: NORTH COAST, District: MORETON, Division: REDCLIFFE, Stats area: 305455063) (Mobile telephone) Sch4p4(6) / 14/06/2021 / 20210614 --;--:-----
- Reporting station / 9 / REDCLIFFE STATION / 0454 / QPS / Assignable / 10/06/2021 / 20210610
- Reporting officer / 9 / OPAJDOWSKI, C. / #4039773 / QPS / Police officer / 1324 REDCLIFFE WATCHHOUSE (KLINGNER RD WB and REDCLIFFE PDE, REDCLIFFE QLD 4020 Australia (Patrol group: PENINSULA, Court Dist./Div.: REDCLIFFE, Region: NORTH COAST, District: MORETON, Division: REDCLIFFE, Stats area: 305455063)) / 10/06/2021 / 20210610 --:--:----

Involved property:		
Modus operandi:		
Renorts:		

Supplementary report

Occurrence: QP2101063935 Traffic Crash - With Injury [1410]

@10/06/2021 20:00 (LINKFIELD RD between GYMPIE RD and GYMPIE ARTERIAL ROAD ON RAMP, BTWN () & (S) INTERSECTIONS BALD HILLS QLD 4036 Australia (Patrol

In confidence

Printed by: 4011749 Date: 23/11/2022 13:13 Computer: PC547623 Page 8 of 12

group: NORTH GATEWAY, Court Dist./Div.:

BRISBANE/SANDGATE

T2103560452 [Case officer - Closed] Due: 26/08/2021 Task:

10:35 #4032999 MATHER, S. ->#4021196 LONG, S. [Med] TRAFFIC CRASH WITH INJURY - Linkfield Rd, Bald Hills.

QP2101063935 Traffic Crash - With Injury [1410]

@10/06/2021 20:00 (LINKFIELD RD between GYMPIE RD

#4021196 LONG, S. Author: Report time: 30/07/2021 11:19 Entered by: #4021196 LONG, S. Entered time: 30/07/2021 11:19

Remarks: Narrative:

> In consultation with A/SSGT NOWITZKI, even though Albany Creek are the owning division of the traffic crash that was reported at Redcliffe Station, Albany Creek officers only involvement was obtaining a version from Unit 2 driver.

> For continuity of the investigation it is requested this be returned to Officer CARMICHAEL who interviewed Unit 1 driver and take any necessary prosecution action

Supplementary report

Occurrence: QP2101063935 Traffic Crash - With Injury [1410]

@10/06/2021 20:00 (LINKFIELD RD between GYMPIE RD and GYMPIE ARTERIAL ROAD ON RAMP, BTWN () & (S) INTERSECTIONS BALD HILLS QLD 4036 Australia (Patrol group: NORTH GATEWAY, Court Dist./Div.:

BRISBANE/SANDGATE

Task: T2103582839 [Traffic - Closed] Due: 27/08/2021 13:45

#4020827 HAM, J. ->#4021196 LONG, S. [Med] CRASH BALD HILLS UNIT 1 follow up QP2101063935 Traffic Crash - With Injury [1410] @10/06/2021 20:00 (LINKFIELD RD between GYMPIE RD and GYMPIE ARTERIAL ROAD

ON

Author: #4021196 LONG, S. Report time: 24/08/2021 20:42 #4021196 LONG, S. Entered by: 24/08/2021 20:42 Entered time:

Remarks: Narrative:

Contacted U1 and informed them of TIN, obtained email address of: Sch4p4(6)

TIN issued via Qlite Sch4p4(6)

Supplementary report

Occurrence: QP2101063935 Traffic Crash - With Injury [1410]

@10/06/2021 20:00 (LINKFIELD RD between GYMPIE RD and GYMPIE ARTERIAL ROAD ON RAMP, BTWN () & (S) INTERSECTIONS BALD HILLS QLD 4036 Australia (Patrol

group: NORTH GATEWAY, Court Dist./Div.:

BRISBANE/SANDGATE

Task: T2105100491 [Data quality related - Closed] Due:

23/11/2021 08:17 #4033903 TRICKEY, C. ->#4033903 TRICKEY, C. [Low] Cleansing QP2101063935 Traffic Crash - With Injury [1410] @10/06/2021 20:00 (LINKFIELD RD between GYMPIE RD and GYMPIE ARTERIAL ROAD ON

RAM

#4033903 TRICKEY, C. Author: Report time: 26/10/2021 08:17 Entered by: #4033903 TRICKEY, C. Entered time: 26/10/2021 08:17

Remarks: Road Safety cleansed narrative - DO NOT MODIFY

Narrative:

TRAFFIC CRASH WITH INJURY - Linkfield Rd, Bald Hills Saturday 04/06/2021 at approximately 5.30pm.

Unit 1 - XXXX XXX, Mitsubishi Triton Utility XXX

Unit 2 - XXXX XXX, Mazda 3 Utility BT-50 XXX

In confidence

Printed by: 4011749 Date: 23/11/2022 13:13 Computer: PC547623 Page 9 of 12

Unit 3 - XXXX XXX, Mazda 3 Sedan XXX

UNIT 1 VERSION:

To be obtained...

UNIT 2 VERSION:

To be obtained...

UNIT 3 VERSION:

I XXXX state on Saturday the 5th June 2021 around 5.30pm I was driving a Mazda 3 registration XXX on Linkfield Road, Bald Hills. Sch4p4(6)

I approached some traffic that had come to a full stop at a set of lights. I saw the traffic light was red. I recall about four or five vehicles were stationary in front of my car. I came to a full stop and I would have been stationary for about 30 seconds. I heard a loud noise behind me that sounded like heavy braking. I then heard a loud bang which sounded like two vehicles colliding. I felt an impact that jolted me forward in my seat. I quickly applied the brakes which caused me not to hit the vehicle in front as I left enough space between us. Sch4p4(6)



POLICE ACTION:

Photographs of each unit involved taken by Unit 3 and provided to Police (attached for reference)

Sch4p4(6)

4021196-Contacted U1 and informed them of TIN, obtained email address of: XXXX

TIN issued via Qlite for Follow too close QP21XXX refers

Supplementary report

Occurrence: QP2101063935 Traffic Crash - With Injury [1410]

@10/06/2021 20:00 (LINKFIELD RD between GYMPIE RD and GYMPIE ARTERIAL ROAD ON RAMP, BTWN () & (S) INTERSECTIONS BALD HILLS QLD 4036 Australia (Patrol

group: NORTH GATEWAY, Court Dist./Div.:

BRISBANE/SANDGATE

Task: T2105100491 [Data quality related - Closed] Due:

23/11/2021 08:17 #4033903 TRICKEY, C. ->#4033903 TRICKEY, C. [Low] Cleansing QP2101063935 Traffic Crash - With Injury [1410] @10/06/2021 20:00 (LINKFIELD RD between GYMPIE RD and GYMPIE ARTERIAL ROAD ON

RAM

Author: #4033903 TRICKEY, C.
Report time: 26/10/2021 08:17
Entered by: #4033903 TRICKEY, C.
Entered time: 26/10/2021 08:17

Remarks: Amendments made by QLD Road Crash Data Unit.

Narrative:

This crash has been statistically cleansed by the author for the Queensland Road Crash Data Unit.

MVC report

Occurrence: QP2101063935 Traffic Crash - With Injury [1410]

In confidence

Printed by: 4011749 Date: 23/11/2022 13:13 Computer: PC547623 Page 10 of 12

@10/06/2021 20:00 (LINKFIELD RD between GYMPIE RD and GYMPIE ARTERIAL ROAD ON RAMP, BTWN () & (S) INTERSECTIONS BALD HILLS QLD 4036 Australia (Patrol group: NORTH GATEWAY, Court

Dist./Div.: BRISBANE/SANDGATE

Task:

Reporting officer: #4039773 OPAJDOWSKI, C.

Report time: 10/06/2021 20:17

Entered by: #4039773 OPAJDOWSKI, C.

Entered time: 10/06/2021 20:17

Reporting officer No FCU investigating: No

attended scene:

FCU officer:

Police vehicle No Number of units 3 Off/on road: On road

involved: involved:

Nature of crash: Rear-end

Severity of crash: Injury (medical treatment - not admitted)

Vehicle towed from No

scene:

Prop. Damage value:

Speed limit: 70
Number of lanes: 2
Horizontal road Straight

alignment:

Vertical road Level

alignment:

Roadway feature: Merge lane
Site conditions: Not applicable
Road surface: Sealed - dry
Traffic control: No traffic control
Lighting conditions: Darkness - lighted

Atmospheric Clear

conditions:

Visibility conditions: Not applicable Road conditions: Not applicable

DCA code primary: 301 VEH'S SAME DIRECTION: REAR END 301 VEH'S SAME DIRECTION: REAR END

category:

DCA code reason:

Narrative:

TRAFFIC CRASH WITH INJURY - Linkfield Rd, Bald Hills Saturday 04/06/2021 at approximately 5.30pm.

Unit 1 - Sch4p4(6) Mitsubishi Triton Utility Sch4p4(6)

Unit 2 - Sch4p4(6) Mazda 3 Utility BT-50 Sch4p4(6)

Unit 3 - Sch4p4(6) Mazda 3 Sedan Sch4p4(6)

UNIT 1 VERSION:

To be obtained...

UNIT 2 VERSION:

To be obtained...

UNIT 3 VERSION:

Sch4p4(6)

In confidence

Printed by: 4011749 Date: 23/11/2022 13:13 Computer: PC547623 Page 11 of 12

Sch4p4(6)

POLICE ACTION:

Photographs of each unit involved taken by Unit 3 and provided to Police (attached for reference)

TIN issued via Qlite for Follow too close Sch4p4(6) refers